

# IS TRAIL-ORIENTED DEVELOPMENT: THE NEXT "TOD?"



## **PANELISTS**







#### **Matthew Norris**

Senior Associate, Content Urban Land Institute

#### **Alexander Grgurich**

Development Analyst Nelson Construction & Development

#### **Nora Shepard**

Planning Director Salt Lake City Planning Commission



#### **ACTIVE TRANSPORTATION: AN IMPORTANT TREND**


- 50% of U.S. residents say that walkability is a top priority or a high priority when considering where to live
- Bicycling is the fastestgrowing form of transportation for commuters in the United States





## **TRAIL-ORIENTED DEVELOPMENT**

- The value of properties within a block of the Indianapolis Cultural Trail has risen 148% since its opening in 2008
- More than \$750 million worth of new housing has been built along its Minneapolis' Midtown Greenway





#### **KEY ACTIVE TRANSPORTATION DEVELOPMENT FEATURES**

- Dedicated bicycle storage areas
- Extra wide hallways or bike elevators
- Bicycle workrooms
- Bike washing stations
- Bike valet service
- Showers and locker facilities
- Bicycle parts or mechanic available on-site
- On-site bike rentals or bike share service
- Bicycle park and ride
- Project investments in public active transportation infrastructure





#### **MOZAIC: MINNEAPOLIS, MN**

**Developer:** Ackerberg Group

**Project Type:** Mixed-use

**Building Size:** 77,000 square feet (7,200 sq m); 200,000 square feet (18,600 sq m) in new phase

#### ACTIVE-TRANSPORTATION-FRIENDLY FEATURES 🗸

- Pedestrian and bicyclist bridge and ramp
- Bicycle storage
- Locker room with showers





#### THE CIRCUIT TRAILS: GREATER PHILADELPHIA, PA

**Project type:** Off-road trails

**Usage:** Up to 1 million pedestrians and bicyclists annually

**Length:** Planned 750 miles (1,200 km); 300 miles (483 km) currently complete

**Cost:** Varies, depending on trail alignments, location, infrastructure

#### DEVELOPMENT, QUALITY OF LIFE AND ECONOMIC IMPACTS

- Schuylkill River Trail generated \$7.3 million in direct economic impact along its route in 2009
- Properties within a quarter-mile (0.4 km) of the Radnor Trail in Radnor, PA were valued on average \$69,000 higher than other area properties







Alexander Grgurich Nelson Construction & Development alexander@nelsonconstruct.com



# bici flots








































#### SALT LAKE CITY EFFORTS




## PLAN SALT LAKE GUIDING PRINCIPAL


A transportation and mobility network that is safe, accessible, reliable, affordable, and sustainable, providing real choices and connecting people with places.













A VISION AND POLICYPLAN PROMOTING DOWINT OWNS ALL LAKE CITY AS AN INTERNATIONALLY-RECOGNIZED DESTINATION AND A VIBRANT NEIGHBORHOOD DEFINEDBY MOUNTAIN BEAUTY AND THE BEST QUALITY OF LIFE INTHE COLMTRY ON May 24, 2016 A MUNICIPANILG.COM A DOWNTOWN FOR ALL AGES

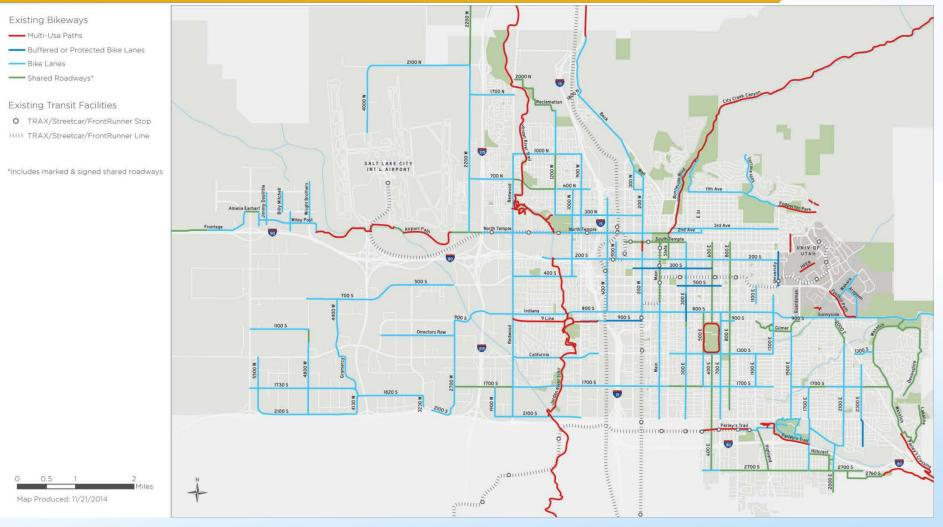
The second s

Salt Lake City PEDESTRIAN & BICYCLE

Master Plan

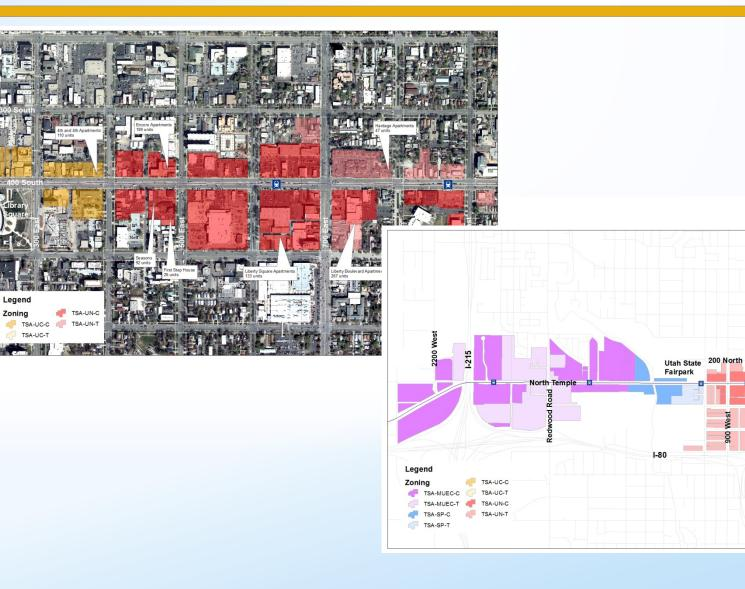
Prepared for Salt Lake City by Alta Planning + Design December 2015

#### **PEDESTRIAN AND BICYCLE MASTER PLAN**





#### ZONING



400 West

1-15

#### **ON THE GROUND**





#### AIR QUALITY!!!!!



#### CASE STUDY





- Close to Trax
- Bike Racks and Wash
- Close to Downtown Business District





#### THANKS!

Nora Shepard, AICP Director, Salt Lake City Planning Division Department of Communities and Neighborhoods 451 South State Street, Room 406 Salt Lake City, UT 84114 <u>Nora.shepard@slcgov.com</u> <u>www.SLCGOV.COM</u> 801-535-7226

